

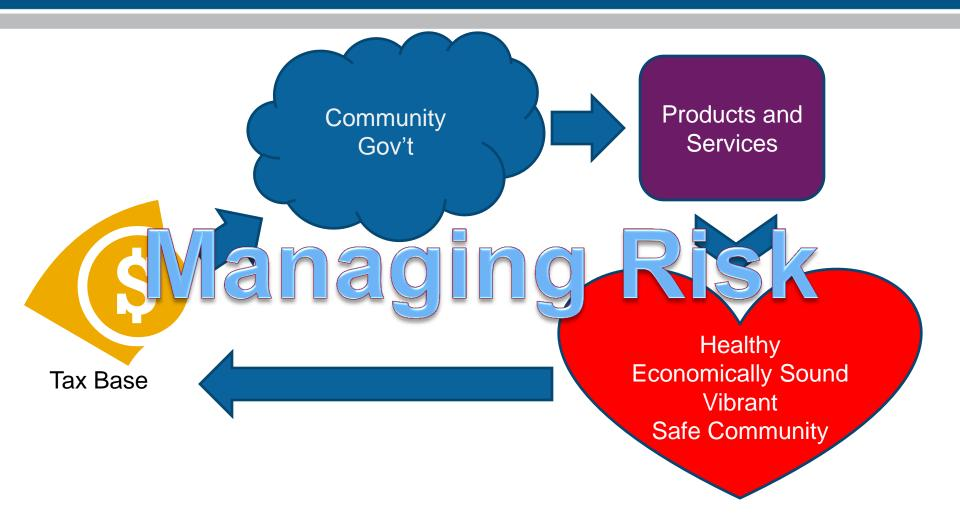


Risk Mapping, Assessment, and Planning (Risk MAP)

Doug Bellomo Director, Risk Analysis Division, FEMA March 24, 2014



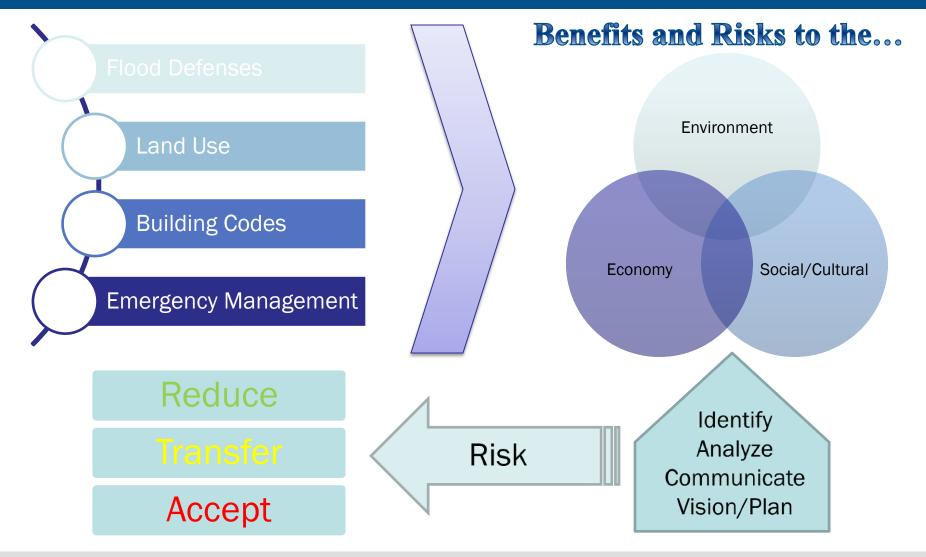
Actively Manage Risks – Know what is valued and what threatens it





Increasing Resilience Together

Flood Risk Management – One Specific Peril





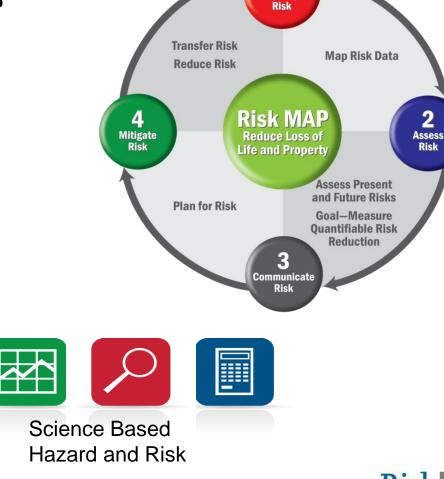
Risk MAP (Mapping, Assessment, and Planning)


Through collaboration with State, Local, and Tribal entities, Risk MAP will deliver <u>quality data</u> that increases <u>public awareness</u> and leads to <u>action that reduces risk</u> to life and property



FEMA

Watershed Approach





Increasing Resilience Together

Identify





